# YMC-BSM (Boreal Summer Monsoon) study in 2018 campaign

Ryuichi Shirooka (JAMSTEC)

In collaboration with

Satoru Yokoi, Junko Suzuki, Shin-Ya Ogino, Tomoe Nasuno, Masaki Katsumata, Kunio Yoneyama (JAMSTEC)

Esperanza O. Cayanan , Flaviana Hilario (PAGASA) Mukri Halimurrahman (LAPAN) Nguyen Vinh Thu (VMHA)

#### YMC BSM2018 (Years of the Maritime Continent -- Boreal Summer Monsoon study in 2018) Atmospheric convection caused by diurnal change and BSISO Air-sea interaction over warm pool Boreal Summer Intra-Seasonal Oscillation Interaction between <u>UTLS</u> (Upper Troposphere and Lower Stratosphere) 30 YMC-BSM2018 Laoag: 18.2N, 120.5E Intensive radiosonde Period: Hanoi:21.0N, 105.9E Comparison (LMS-GRAW-Vaisala) Special sonde (ECC, CFH) 1 July - 31 August, 2018 **GNSS** water vapor R/V Mirai: 13.0N, 137.0E Hanoi 🗙 X-MP Radar **Buov** operation Participants: 20 during 25 - 28 Aug. Laoag Dual Doppler obs. Japan (JAMSTEC, NME, with R/V Thompson Ho Chi Minh:10.8N, 106.7E Kyoto Univ.), Palau (NWS), Special sonde (ECC) Daet Philippine (PAGASA, UP), Mirai Ho Chi Minh 🗱 Indonesia (LAPAN, BMKG), Guiuan 10° Wave glider Vietnam (VMHA) **UTLS** Convection Radar EAR 🗱 **AWS** 0° Koror: 7.3N, 134.5E Intensive radiosonde Kototabang (EAR): 0.25, 100.3E LIDAR and AWS Radiosonde (Intensive) Special sonde (ECC, CFH, CPS, SKYDEW)

120

-10°

100

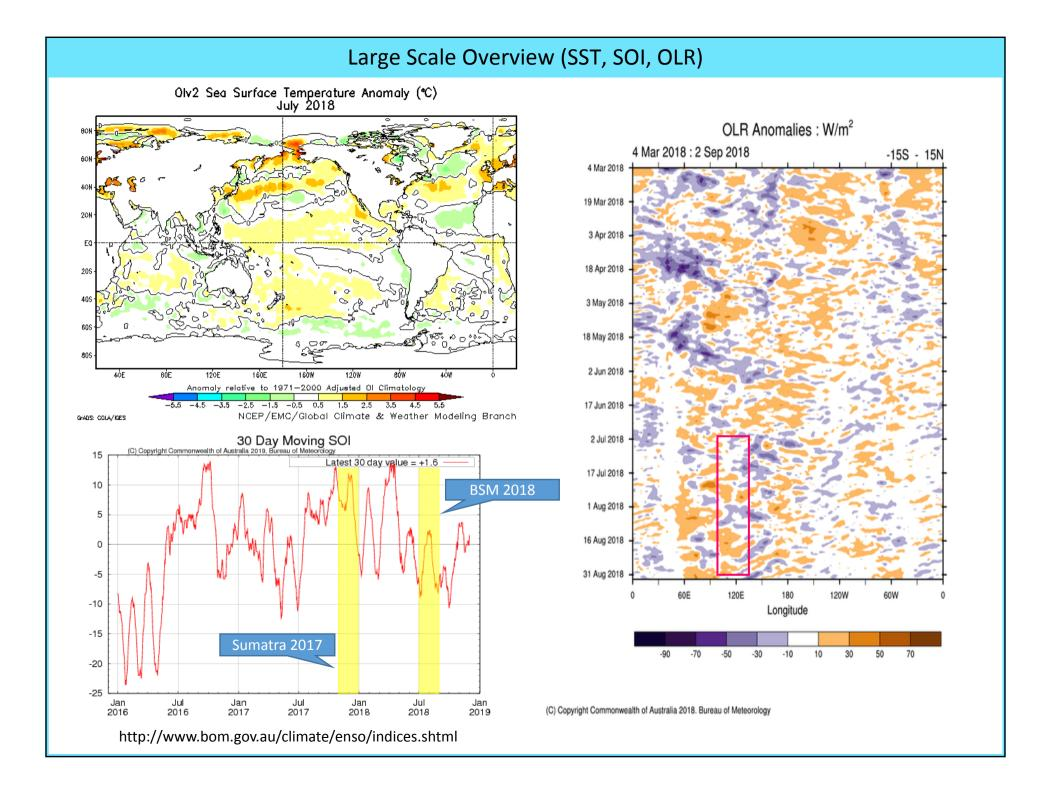
Wave glider base

140°

Special sonde (ECC, CFH)

Ship

Wave glider



#### BSISO (Boreal Summer Intra-Seasonal Oscillation) index during the IOP Active BSISO in early July OLR(7.5S-7.5N) & reconst. BSISO 16MAR2018 BSISO reconst. BSISO is neutral in August (Monsoon is Active in August) 1APR2018 western North Pacific western Pacific 16APR2018 1 MAY2018 16MAY2018 1JUN2018 -16JUN2018 1JUL2018 :PC1 -:PC2 MJO16JUL2018 filteredreal time 1AUG2018 :PC1 :PC2 BSIS0 16AUG2018 1SEP2018 filteredreal time 6ÔE 120E 180 6Ò₩ 16MAR 1APR 16APR 1MAY 16MAY 1JUN 16JUN 1JUL 16JUL 1AUG 16AUG 1SEP 2018 120W http://iprc.soest.hawaii.edu/users/kazuyosh/Bimodal\_ISO.html

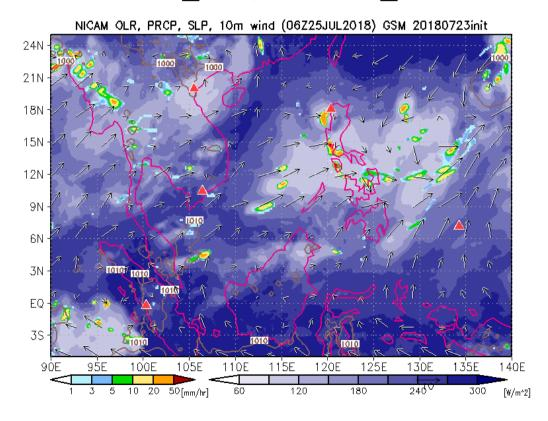
#### YMC BSM 2018 numerical model study

NICAM (Nonhydrostatic Icosahedral Atmospheric Model) forecast Start from 11 July 2018 ...

with Global 14km horizontal resolution (38 V-Level, Top~40km)

- 1) 5 days forecast every day Init.: GSM, NEXRA ensemble mean
- 2) 30days forecast

Init.: NCEP\_FNL, ECMWF\_YOPP



# Results are delivered to observation sites on time

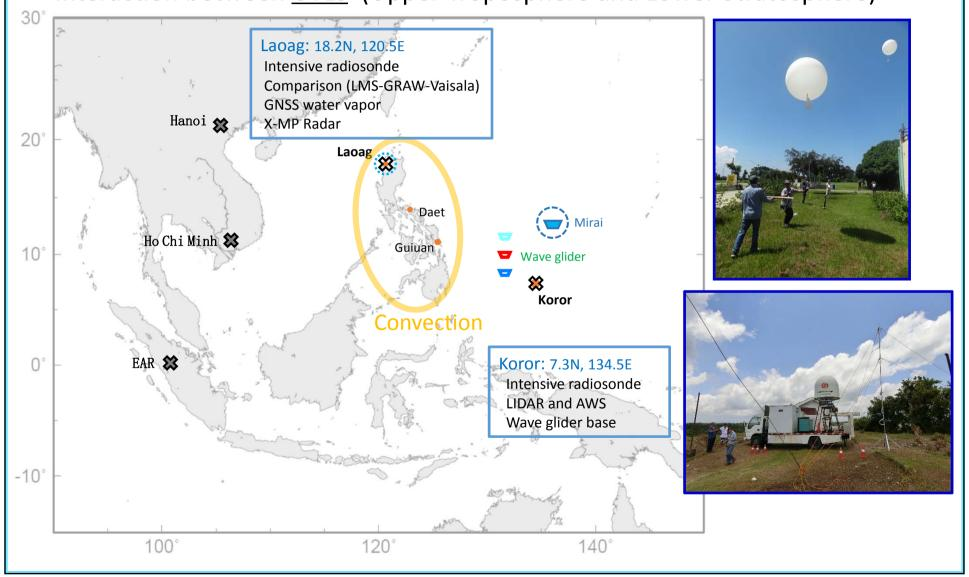
- 15 26 July ... for EAR obs.
  Inactive phase around EAR
  (is good for CFH/ECC obs.)
- 20 27 Aug. ... for MIRAI
  Active convection phase
  in Western Pacific

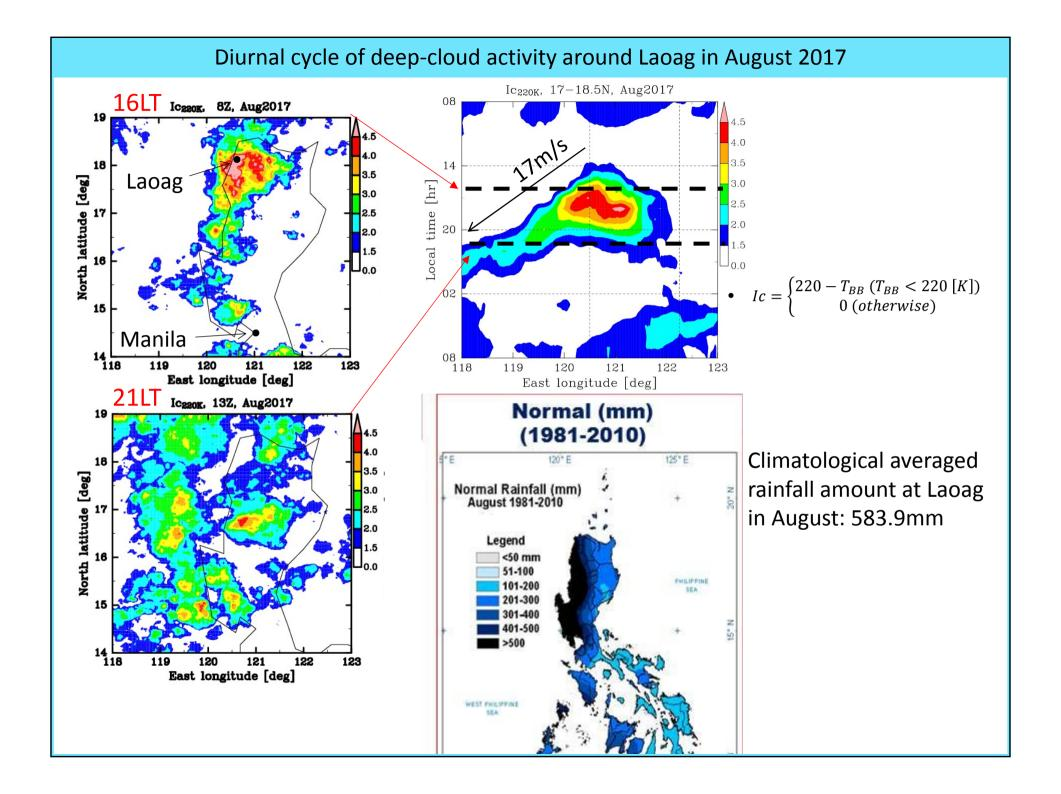
### YMC BSM2018 (Years of the Maritime Continent -- Boreal Summer Monsoon study in 2018

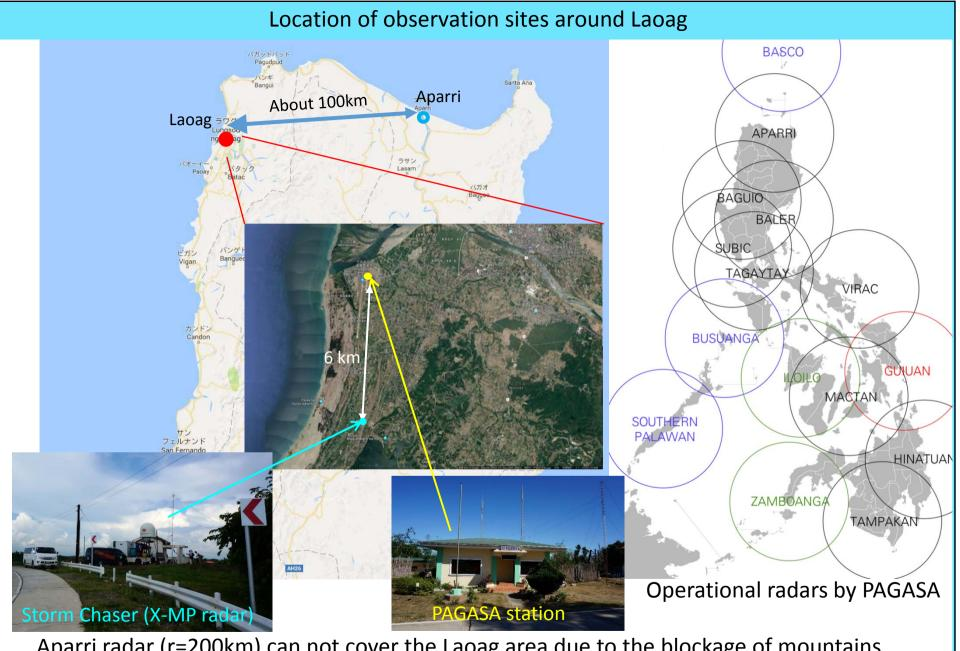
# Atmospheric convection caused by diurnal change and BSISO

Air-sea interaction over warm pool

Interaction between <u>UTLS</u> (Upper Troposphere and Lower Stratosphere)







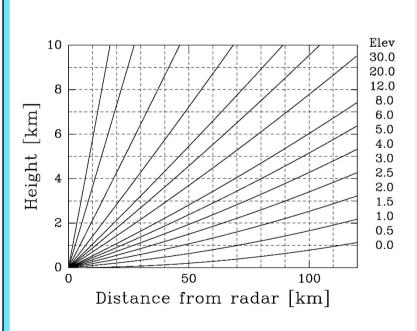
Aparri radar (r=200km) can not cover the Laoag area due to the blockage of mountains between Laoag and Aparri.

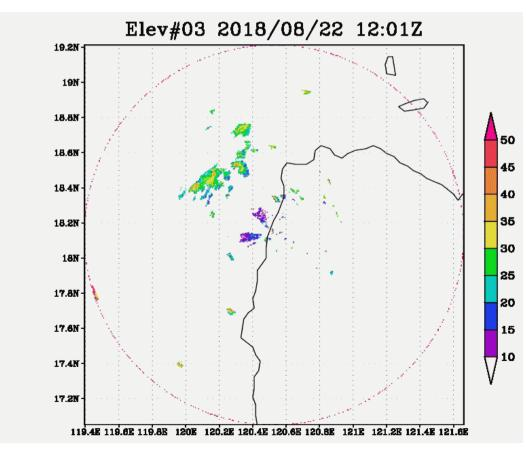
Therefore, we installed an X-band Multi-Parameter transportable Doppler radar near Laoag.

# Transportable X-band radar observation around Laoag

- "Rain watcher" manufactured by JRC
- X-band, Dual-pol, Doppler
- Volume scans with 17 elevation angles, every 10 min, 120-km range.
- Period: whole August 2018







#### Radiosonde inter-comparison at Laoag

- Intensive radiosonde observation (2/day  $\rightarrow$  4/day: 1 July 31 Aug.)
- Comparison of LMS6, Graw DFM-06, and Vaisala RS41-SGP transmitters through simultaneous launches. (27 July – 3 Aug.)
- 20 times: 08LT (1), 11LT (7), 14LT (6), 17LT (5), 20LT (1) LT=UT+8







DFM-06 RS41

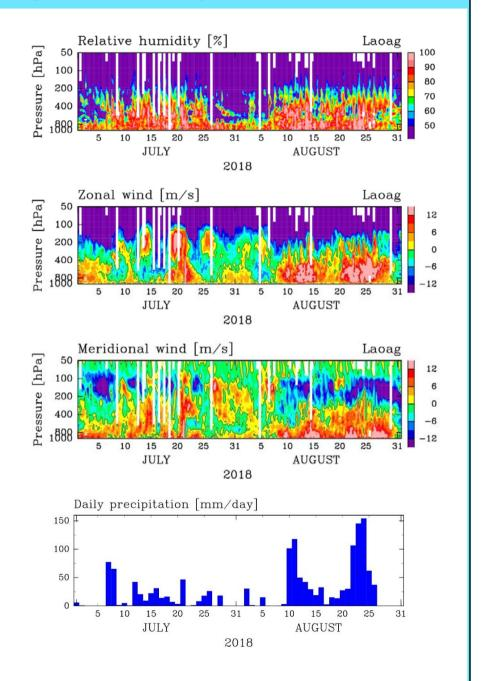






#### Time series (RH, U, V, rain ) at Laoag from July to August 2018

- Intra-seasonal scale fluctuation of humidity.
- Two events of strong south-westerly monsoon winds with lots of rainfall in August.
- Monthly total precipitation in August exceeded 1,000 mm.
- Sonde inter-comparison was conducted during relatively dry period.

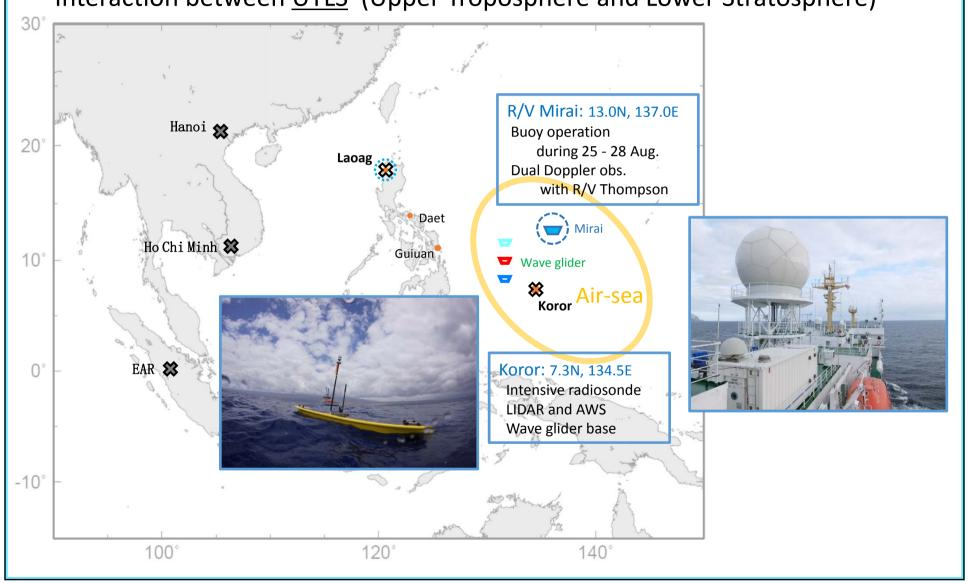


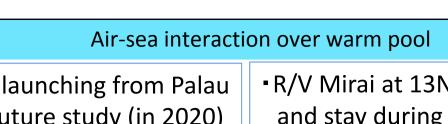
### YMC BSM2018 (Years of the Maritime Continent -- Boreal Summer Monsoon study in 2018

Atmospheric convection caused by diurnal change and BSISO

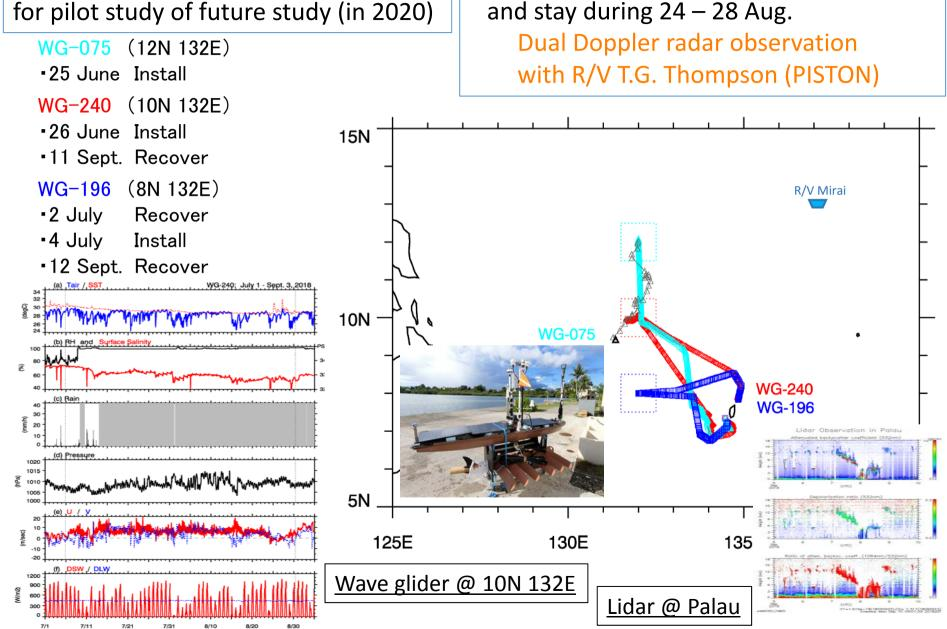
Air-sea interaction over warm pool

Interaction between <u>UTLS</u> (Upper Troposphere and Lower Stratosphere)

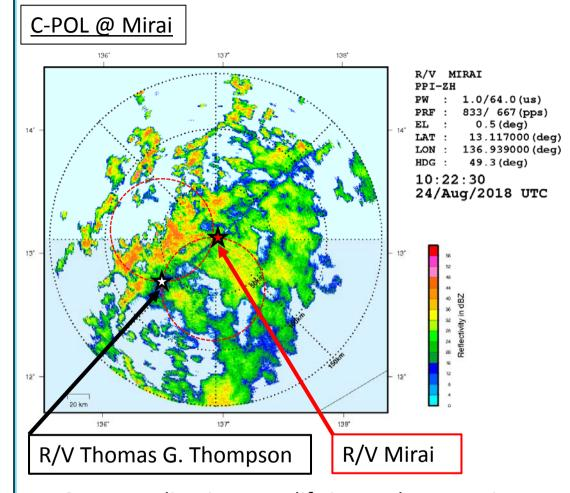




 Wave gliders are launching from Palau for pilot study of future study (in 2020) •R/V Mirai at 13N 137E for buoy operation and stay during 24 – 28 Aug.



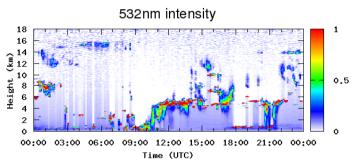
# R/V Mirai observation

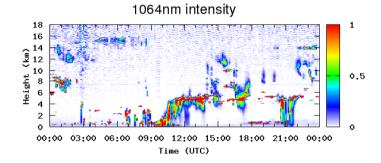


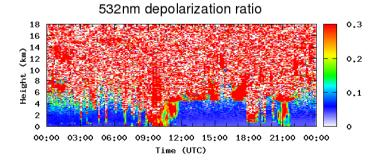
- Scan coordination: modify interval to 7.5-min
- Location coordination: TGT arrange good position by following Mirai action
- 4 days data (10UTC/24 12UTC/28/Aug.)
- Several events available

### Lidar @ Mirai

#### Mirai lidar 180824



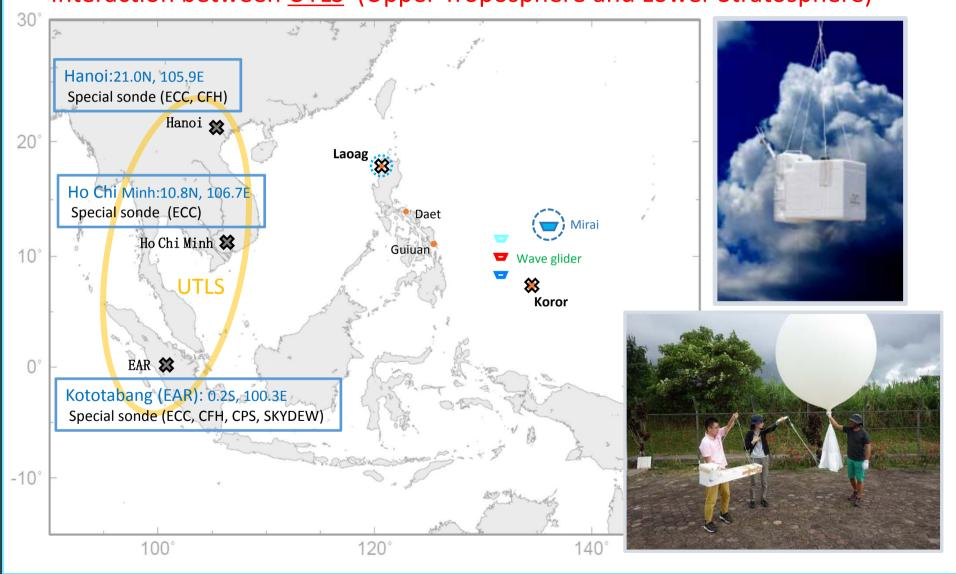


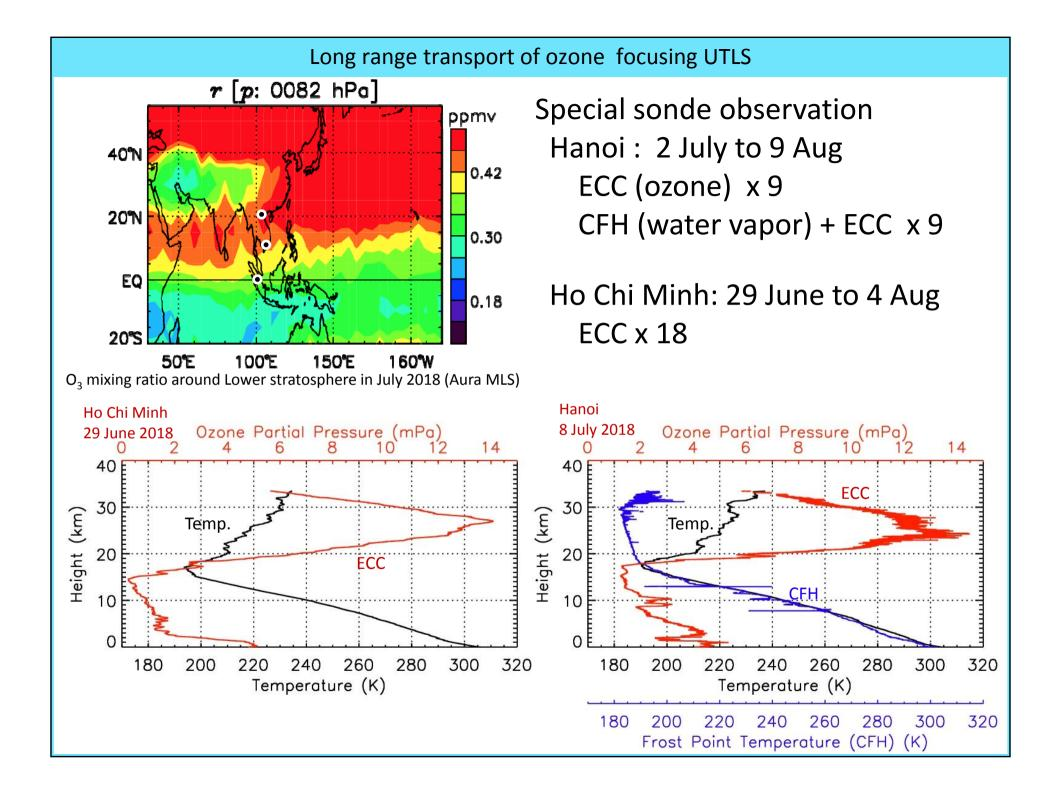


#### YMC BSM2018 (Years of the Maritime Continent -- Boreal Summer Monsoon study in 2018

<u>Atmospheric convection</u> caused by diurnal change and BSISO <u>Air-sea interaction</u> over warm pool

Interaction between <u>UTLS</u> (Upper Troposphere and Lower Stratosphere)





#### Special sonde observation at Kototabang, EAR (Equatorial Atmosphere Radar)

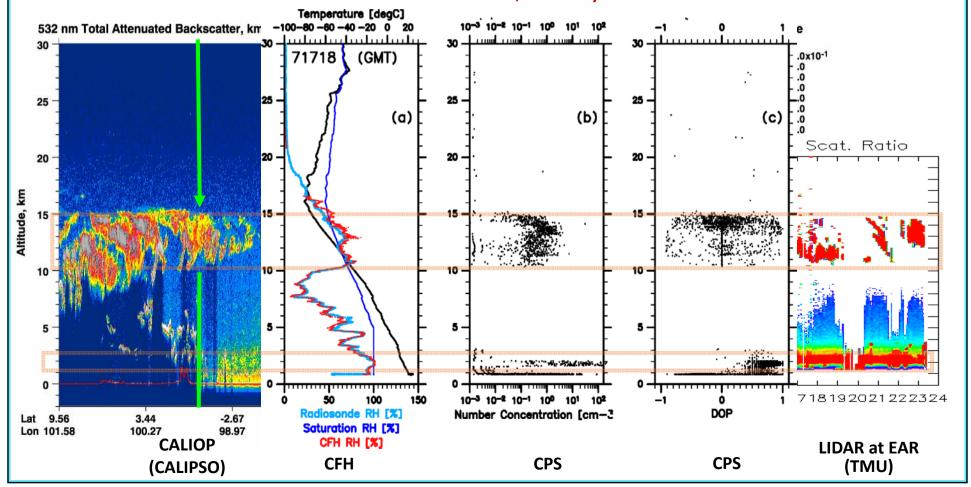
Kototabang (EAR): 10 times launch during 15 to 27 July

 $CFH + ECC \times 3$ ,

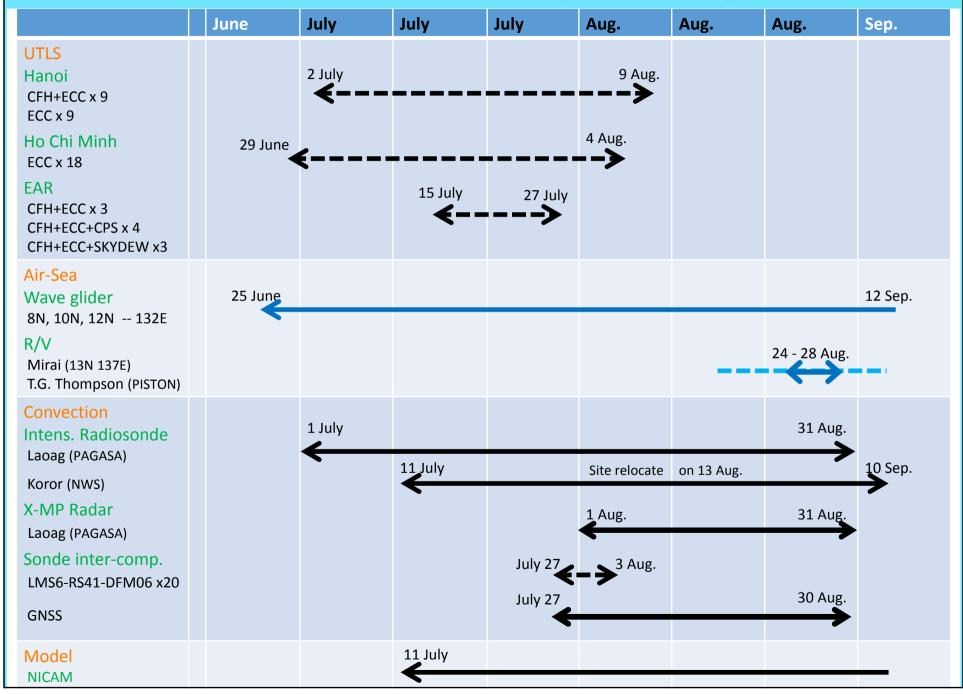
CFH + ECC + CPS (Cloud Particle Sonde) x 4,

CFH + ECC + SKYDEW (Water vapor) x 3

#### CFH + ECC + CPS observation at EAR: 18UTC, 17 July 2018



# YMC Boreal Summer Monsoon study in 2018 campaign



#### Conclusion

- YMC-BSM 2018 was conducted from 1<sup>st</sup> July to 31<sup>st</sup> August 2018, in cooperation with operating agencies of the Maritime Continent countries. The main target phenomena were atmospheric convective activity, air-sea interaction, and UTLS; and the target areas were Philippine, Western Tropical Pacific, and Indochina, respectively.
- Convective activity around Laoag in northern Luzon was strongly affected by BSISO (in July) and Asian monsoon (in August), and showed a significant diurnal change.
- In order to understand air-sea interaction from a new viewpoint, we need to proceed with the improvement of autonomous unmanned surface vehicles.
- Transport of stratospheric ozone is closely related to Asian monsoon activity. The dynamical structure of UTLS should also be noticed.



#### **Abstract**

As a part of the YMC (Years of the Maritime Continent) campaign, Intensive Observation Period (IOP) of the YMC-Boreal Summer Monsoon study in 2018 (YMC-BSM 2018) was set during July 1 to August 31, 2018. The YMC-BSM 2018 is designed to study boreal summer monsoon by conducting various observations at selected sites, where local unique phenomena are often observed.

One key topic of the YMC-BSM 2018 is <u>atmospheric convection</u> associated with northward propagating BSISO (Boreal Summer Intra-Seasonal Oscillation). To study offshore propagation of diurnal cycle of rain and its relation to BSISO, a Doppler radar was deployed in the west coast of the northern Luzon, Laoag area, in Philippines, while radiosonde soundings were enhanced both at Laoag and at Koror, in Palau.

In addition, to study <u>air-sea interaction</u> around the Philippine Sea, three autonomous unmanned surface vehicles equipped with surface meteorological station, ADCP, and GNSS receiver were launched from Palau to occupy 8/10/12N along 132E.

On the other hand, interaction between <u>UTLS</u> (upper troposphere and lower stratosphere) was intensively studied by launching special sondes equipped with ozone-sensor (ECC) and high accurate hygrometer (CFH) at Hanoi and Ho Chi Minh in Vietnam, and at Kototabang, in Indonesia.

During the IOP, near real-time prediction using NICAM (Nonhydrostatic ICosahedral Atmospheric Model) were also performed.